#### Proposal for the protection and conservation of the terra rossa soil profile from Istria in the category of geological monument of nature

#### Mileusnić, Marta; Durn, Goran; Rubinić, Vedran; Žeger Pleše, Irina

Conference presentation / Izlaganje na skupu

Permanent link / Trajna poveznica: https://urn.nsk.hr/urn:nbn:hr:169:491732

Rights / Prava: In copyright/Zaštićeno autorskim pravom.

Download date / Datum preuzimanja: 2024-11-22



Repository / Repozitorij:

Faculty of Mining, Geology and Petroleum Engineering Repository, University of Zagreb







# Proposal for the protection and conservation of the terra rossa soil profile from Istria in the category of geological monument of nature

# Marta Mileusnić, Goran Durn, Vedran Rubinić, Irina Žeger Pleše

<sup>1</sup> University of Zagreb, Faculty of Mining, Geology and Petroleum Engineering, Pierottijeva 6, HR-10000 Zagreb, Croatia

<sup>2</sup> University of Zagreb, Faculty of Agriculture, Svetošimunska cesta 102a, HR- 10000 Zagreb, Croatia

<sup>3</sup> Ministry of Economy and Sustainable Development, Institute for Environment and Nature, Radnička cesta 80, HR- 10000 Zagreb, Croatia





# **TERRA ROSSA**

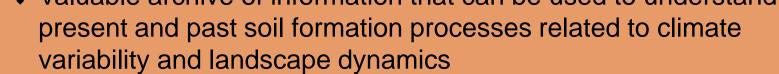
Generic term for red soil formed on carbonate rocks in humid climate

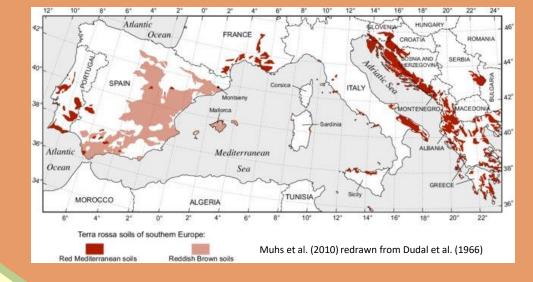
- Cambisols, Luvisols, Nitisols, Leptosols, Lixisols
- Relict soil, polygenetic soil, palaeosol, lithified palaeosol, pedosedimentary complex, soil sediment sediment....
- Valuable archive of information that can be used to understand



Soils and paleosols are essential component of geodiversity

embodying the various geological processes, formations and materials that contribute to the overall richness and complexity of the Earth's landscapes







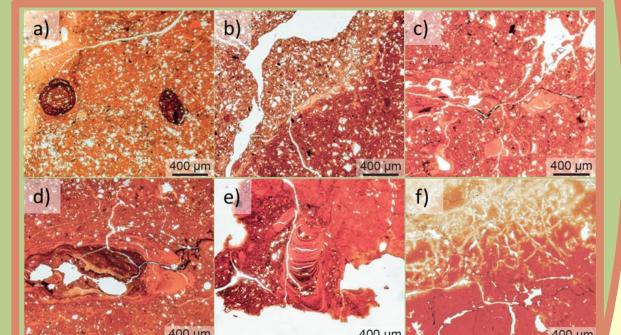




# Koreniki terra rossa soil profile

- Soil profile thickness: 3 m
- Bedrock: lower Eocene limestone
- ✤ 8 non-calcareous soil horizons
- Soil texture: clay (increasing with depth)
- Soil mineralogy: phyllosilicates (<u>kaolinite</u>, muscovite/illite, chlorite and paragonite), <u>quartz</u>, <u>haematite</u>, plagioclase, K-feldspar, and anatase
- Soil geochemistry: low CEC and pH
- Soil processes: kaolinization and Fe-oxide formation
- Sedimentation processes: several signs of colluviation and polygenesis (at least 2 major erosion and sedimentation cycles involved

# WRB classification system: **Rhodic Lixisol** – unique finding!





#### WHERE?

- Peninsula Istria in Croatia (northwestern part of the Adriatic Carbonate Platform)
   SW Istrian planation surface
- wineyard of Coronica winery

- called "Red Istria"

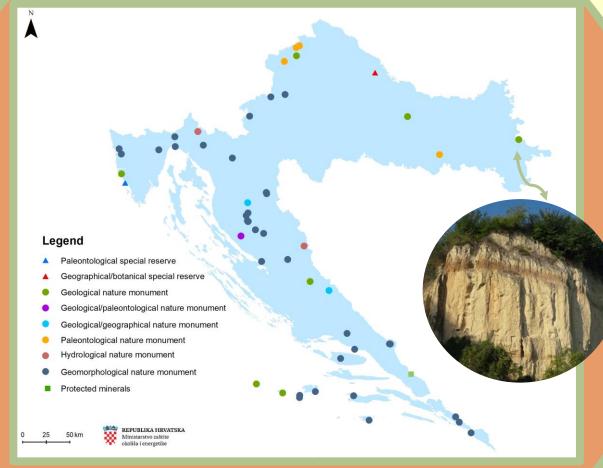
Pedorelics – colluvial and aeolian contribution of allochtonous soil material

See more in: Durn et al. (2023): A tropical soil (Lixisol) identified in the northernmost part of the Mediterranean (Istria, Croatia).- Catena 228









"Gorjanović loess section" – cca 30 m high loess–



STRENGHTS	
-----------	--

#### WEAKNESES

- the first classification of terra rossa soil as Rhodic
  Lixisol
  Iimited availability
  (private property)
- evidence of climate change (tropical soil found in today's temperate humid climate)
- terroir promotion (the land is used by a renowned Istrian winemaker)
- visual appeal of the landscape

### the need to open a profile in the form of a pedological pit (permits and investments required)

**OPPORTUNITIES** 

THREATS

pedological pit

# palaeosol sequence exposed along the Danube in Vukovar is only geological monument partly related to soil.



## **Geosite protection procedure**

- Request (issued by Public Institution Natura Histrica, Faculty of Mining, Geology and Petroleum Engineering, Croatian Geological Society)
- Positive opinion (Istrian County, Ministry of Economy and Sustainable Development (Nature Protection Directorate)
- Proposal of the proclamation act (Istrian County Assembly) based on:
  - **statement** (on the funds provided for the implementation and the management of the protected area)
  - expert background (values and characteristics of the area; management)
  - geodetic reference frame
- Public consultation (public inspection and public presentation)
- Proclamation act (Istrian County)

•	field workshops, professional excursions)	•	permits for the construction of a
•	additional scientific research (the construction of a pedological pit offers opportunities for further geological, pedological, environmental and agricultural research, monitoring and experiments)		pedological pit, declaration of a locality on a priva parcel
•	the organization of tourist tours that promote the natural and cultural heritage of the region and sustainable tourism focusing on local geology and pedology, culture, history and the wine production process with an emphasis on the importance of terroir	·	technical challenges in the construction of a pedological pit
		•	maintenance of th







This work has been fully supported by the Croatian Science Foundation (project no. IP-2019-04-8054 WIANLab - "Western Istrian Anticline as an ideal natural laboratory for the study of the regional unconformities in carbonate rocks".